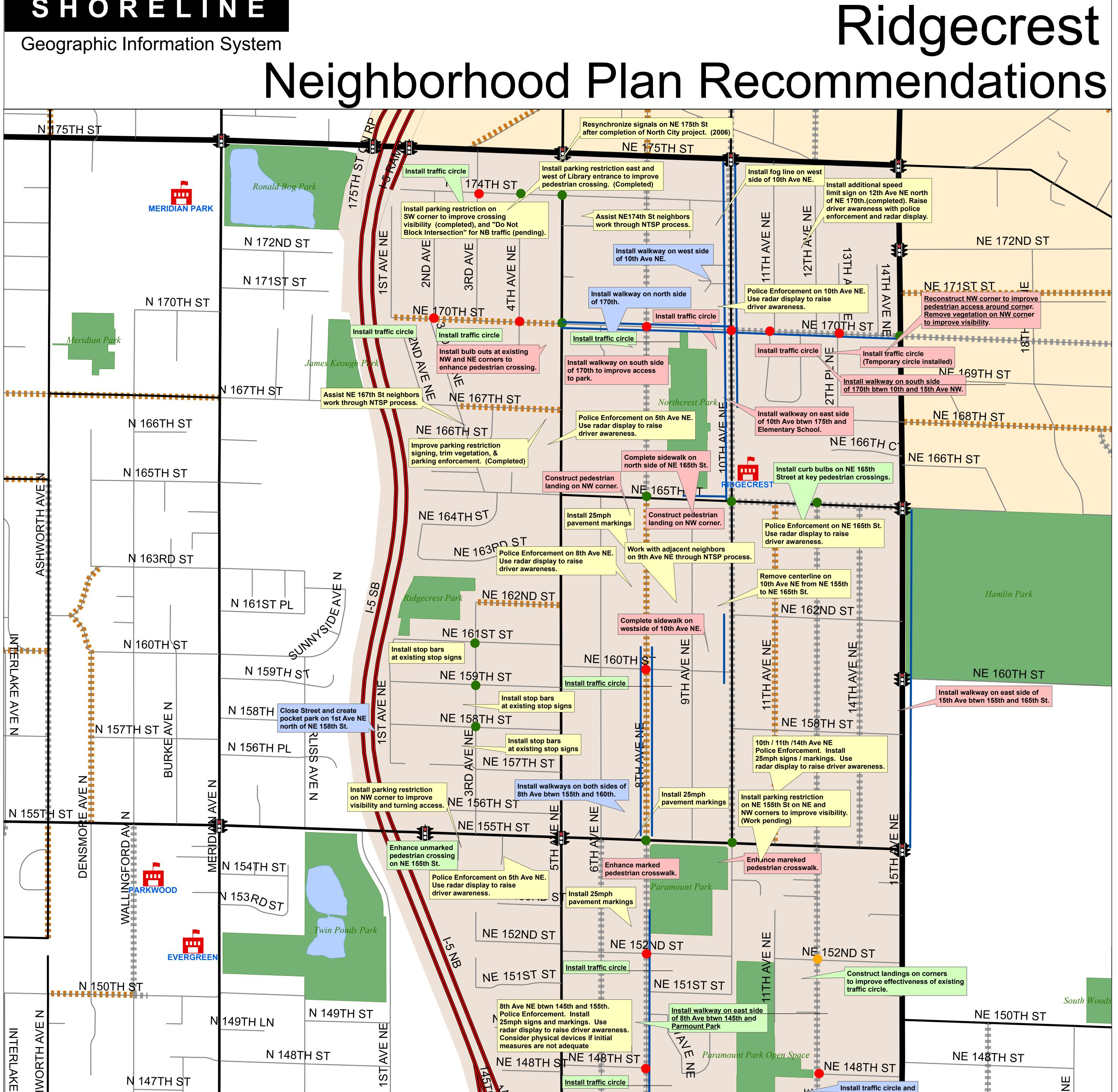

## SHORELINE

Geographic Information System





N 145TH \$T

\_egend

AVE

Z

**Improvement** Improvement Improvement Active NTSP Street **Improvement** NTSP (Historical)

N 147TH ST

Proposed Traffic Circle

1

- Spot Intersection Improvement
- Existing Traffic Circle
  - Proposed Sidewalk Location High Priority Recommendation Medium Priority Recommendation

TON RP

9

Install 25mph

Z

pavement markings

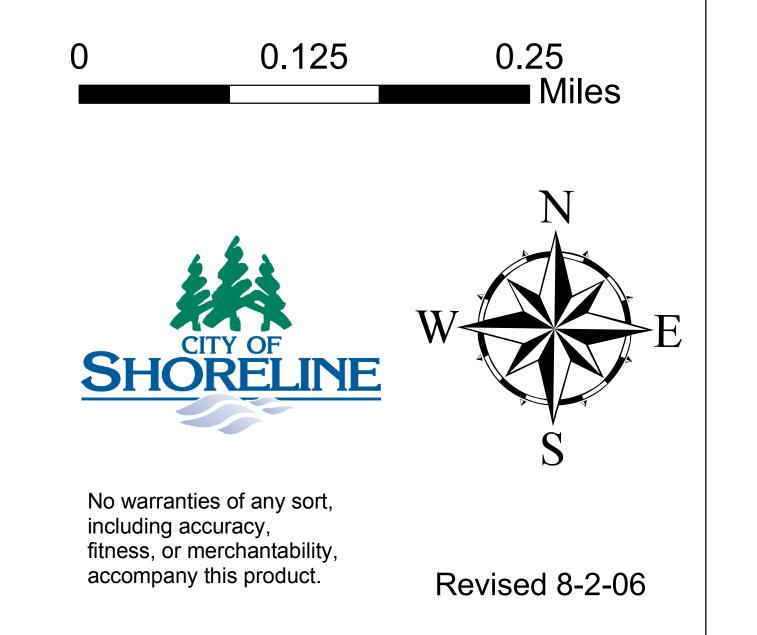
16 1

NE 145TH ST

Low Priority Recommendation

Recommendations which are completed or will be incorporated into existing annual program work plan.

Recommendations underlined were recieved through neighborhood open house review on 6-29-06



N**⋢** 147TH ST

#

Install traffic circle and

ntersection approach

Police Enforcement on 12th Ave NE.

Install 25mph signing/ markings.

12™H AVE